

Commission on the History of Cartography http://www.icahistcarto.org

Introduction

In 2007 the WG on the History of Colonial Cartography amalgamated with the existing ICA Commission on the History of Cartography with Prof Elri Liebenberg (South Africa) as Chair. Dr Peter Collier of Portsmouth University (UK) and Dr Imre Josef Demhardt (University of Texas at Arlington) have acted as Vice-Chairs. The Commission currently has 62 members of which 30 can be regarded as "active".

Terms of Reference

During the period 2007-2011 specific attention was given to

1. The investigation of the impact of technological innovations during the last two centuries.

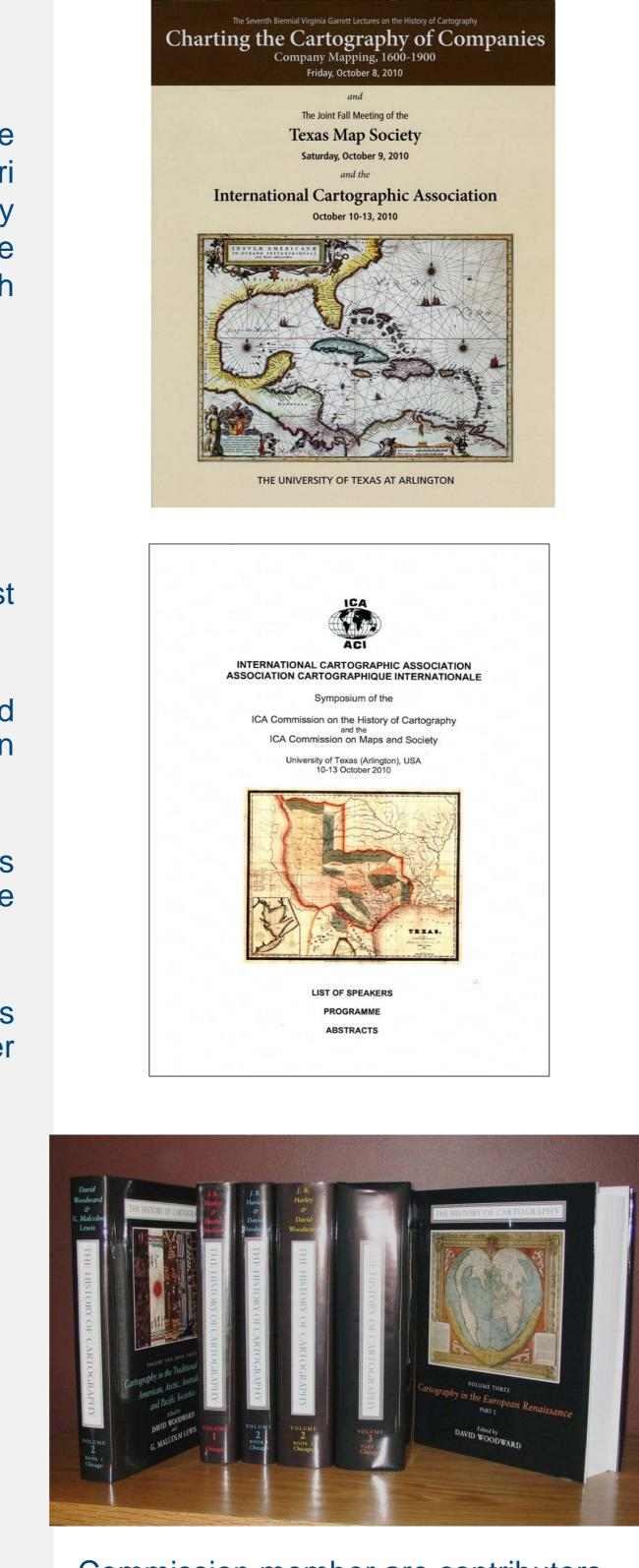
2. The documentation of the recent history of GI science in general and computer-aided mapping and Geographical Information Systems in particular.

The examination of the changing role of maps worldwide as 3. cartographical (as opposed to historical) documents during the late 18th, the 19th and the 20th centuries.

4. The maintenance of a dedicated website <u>www.icahistcarto.org</u> which acts as source of reference and database for commission members and other interested researchers.

Commission meetings

- **2008**: 2nd International Symposium on the History of Cartography, University of Portsmouth, UK, 10-13 September 2008.
- 2009: Commission meeting in Copenhagen, Denmark, 11 July 2009.
- 2009: ICC2009, Santiago de Chile.
- **2010:** 3rd International Symposium on the History of Cartography, University of Texas (Arlington), Texas, 10-13 October 2010.
- **2011**: Workshop at the Bibliothèque Nationale, Paris, 2 July 2011.



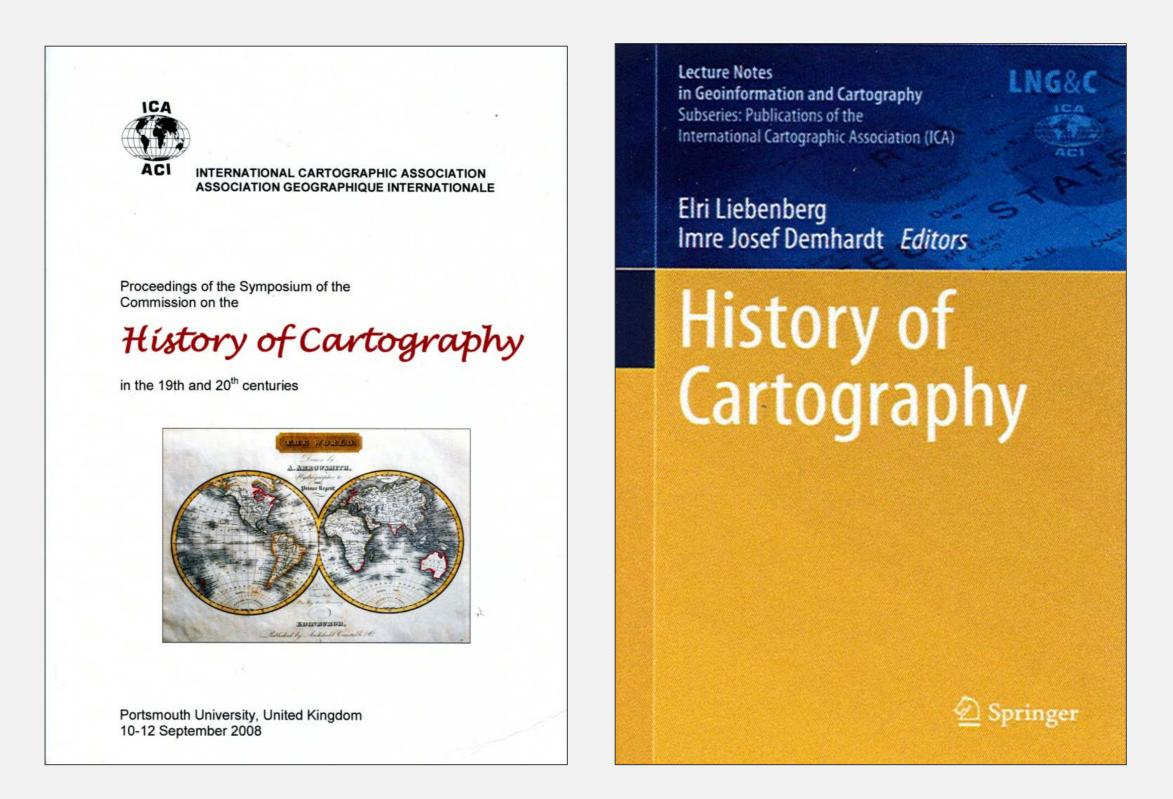
Commission member are contributors to the History of Cartography Project of the Chicago University Press

Publications

- ICA. 208 pp. ISBN 978-0-620-43750-9
- 2 Elri Liebenberg and Imre Josef Demhardt (eds.). 2011. 978-3-642-19087-2. (Forthcoming August 2011).

Website

upgraded during the reporting period.

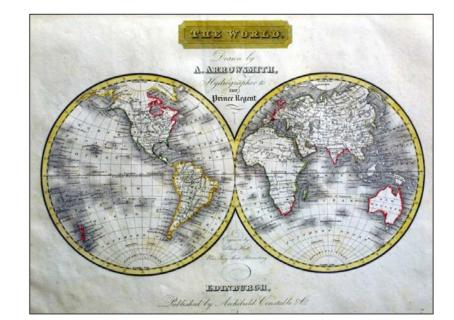


2012 Symposium

The Commission's 4th International Symposium will take place in Budapest, Hungary

For more information on this commission, see www.icahistcarto.org or contact Elri Liebenberg at elri@worldonline.co.za





1. Elri Liebenberg, Imre Josef Demhardt and Peter Collier (eds.). 2008. Proceedings of the Symposium on the History of Cartography in the 19th and 20th centuries, Portsmouth University, UK, 10-12 September 2008. Pretoria:

History of Cartography. Vol 6 in the Series: Lecture Notes in Geoinformation and Cartography, Sub-series: Publications of the International Cartographic Association (ICA) . Heidelberg, Germany: Springer. Hardcover, 300 pp. ISBN

The Commission's website **www.icahistcarto.org** was redesigned and

