

ICa news nouvelles de l'acı

icaci.org | issn 2308-1023

biannual newsletter | number :: numéro 63 | december :: dècembre 2014

president's report



Dear Colleagues

It is my sincere pleasure to announce that at its 31st General Assembly, the International Council for Science (ICSU) has accepted the International Cartographic

Association (ICA) as its full International Scientific Union member. ICSU is a global non-governmental scientific organization devoted to international cooperation in the advancement of science. Its mission is to strengthen international science for the benefit of society. ICSU comprises 120 multidisciplinary national scientific members representing

140 countries and 31 disciplinary international scientific unions. From now on ICSU has 32 International Scientific Union members, giving Cartography a strong voice in the world of science through our Association.



ICA is proud to announce, that at the 4th session of the United Nations (UN) Committee of Experts on Global Geospatial Information Management held in the UN Headquarters in New York, 6-8 August 2014, the ICA's Initiative on the International Map Year 2015-2016 was received positively.

> 0

27th international cartographic conference 2015 rio de janeiro

Welcome to Rio!



The upcoming International Cartographic Conference (ICC) in Rio de Janeiro, Brazil, is a unique opportunity to meet colleagues, present your work, exchange ideas, display your cartographic products, get connected with the global community of cartographers and GIScience researchers and practitioners, and have a good time in one of the most famous cities in the world!

Why this is a great opportunity? Simply because the fields of Cartography and GIScience are becoming more relevant than ever. Modern Cartography is

critical to mankind; without maps we would be "spatially blind". Knowledge about spatial relations and location of objects is extremely important for enabling economic development, managing and administering land, handling disasters and crisis situations or simply to show individuals the best way to get to a specific place. Cartography is also most contemporary. New and innovative technologies support cartographers' work. Maps can be derived automatically from geodata acquisition methods such as laser scanning, remote sensing or sensor-networks. Smart models of geodata > 04

in this issue

president's report :: 01

27th international cartographic conference 2015 :: 01

from the editor :: 02

international map year :: 03

ica news

ica executive committee :: 04
ica news contributions :: 04
map of the month 2014 exposé :: 05
25 years ago... :: 08
children's map award 2015... :: 08

icc 2017 :: 05

profiles

trisha moriarty :: 06

map :: 06

the british cartographic society :: 07

reports

ica commissions :: 09

cartographic meetings and events :: 15

obituary :: 18

calendar :: 19

ica affiliate members :: 19

children's map gallery :: 20

Panorama of Rio de Janeiro, Brazil, host city of the 27th International Cartographic Conference, 23-28 August 2015 | *Photography Pedro Kirilos, RioTour*



from the editor

Going through a selection of maps produced by the New Zealand government in the 19th century I was astonished by the number of people mentioned on the actual sheets. For example, the "Township of Carnarvon" [part of the present Tangimoana] map from 1878, documents no less than five names of people that carried out various duties relevant to producing this cadastral plan, i.e. Surveyor General, Chief Surveyor, District Surveyor, Draughtsman and Photo-lithographer. This information can be used in a variety of ways, from researching the history of the local surveys and reproduction methods to tracing people's careers and dating the actual map.

But to me these names are above all testimony to the pride these people had in surveying a new township, in approving its legal status, in drawing the plan and finally in reproducing it on a piece of paper which we can still touch, read and marvel at over 137 years later. These names give the map its authority, but also expose them to scrutiny, both professional and ethical - is the map surveyed, drawn and reproduced to appropriate standard, does the map convey truth about the place, its location, size and property boundaries - something these people were prepared to undergo. The inclusion of people's names makes the map more 'human' and therefore, for us cartographers, easier to relate to. Its simplicity is its beauty, but the names are its soul.

It is saddening that the modern maps produced by national mapping organisations no longer bear the names of the people who helped to create them. Along with the names, the elevated esteem of our profession has disappeared, no longer regarded by the public as having the same recognition as an engineer or a surveyor.

This issue of *ICA News* invites us to ICC 2015 in Rio de Janeiro and celebrates our full membership of ICSU, a process that started 25 years ago! It also farewells Ramón Lorenzo, who contributed so much to the ICA and Spanish cartography. Thank you again for contributions and support.

Igor Drecki | Editor ICA News | ICA •

The **ICA news** is published by the International Cartographic Association (ICA).

President: **Georg Gartner** | Technische Universität Wien | *Austria*

Secretary General & Treasurer: László Zentai | Eötvös Loránd University | *Hungary*

Editor ICA News: **Igor Drecki** | The University of Auckland | *New Zealand*

Assistance of the **Hong Kong Polytechnic University** with the production and distribution of *ICA News* is gratefully acknowledged.

© International Cartographic Association (ICA) 2014

president's report

The meeting's resolution reads:

"The Committee endorses the International Map Year 2015-2016 as proposed by the International Cartographic Association as a valuable means to promote the importance of maps and geoinformation."

With this outcome, we have reached the most prominent step towards our planned activities coordinated by the Working Group on the International Map Year, chaired by Bengt Rystedt, and consisting of Ferjan Ormeling, Aileen Buckley, Serena Coetzee, Vít Voženílek, Ayako Kagawa and David Fairbairn.

The concept of International Map Year (IMY) is to illustrate to the general public, as well as to decision-makers, the importance of making and using maps in a global context. Maps are key interfaces between geodata, technologies and human users. To highlight the importance of maps means to highlight the importance of all geo-domains. As everything happens somewhere, the knowledge, handling and communication about this somewhere becomes more and more important - just think about assisting decision-makers to better understand and tackle global challenges, such as sustainable development, world peace or security. The celebration of IMY will therefore be a joint effort of the International Cartographic Association (ICA) and the United Nations Committee of Experts on Global Geospatial Information Management (UN-GGIM). The International Map Year will be formally launched at the ICA's International Cartographic Conference in Rio de Janeiro, Brazil, on 23 August 2015 and continue until the end of 2016. The planning for national events associated with the International Map Year will start at the beginning of 2015.


We ask all national and affiliate members of ICA, all ICA Commissions and the entire community of cartographers, map researchers and enthusiasts to participate in the celebrations of the International Map Year. Every activity related to the IMY is welcome, but organising a local map day might be a good way to start. Check out internationalmapyear. org for more information.

ICA is looking forward to the International Cartographic Conference (ICC) 2015 in Rio de Janeiro, Brazil. The response to the Call for Papers was unexpectedly high with a large number of submissions. The Scientific Committee, chaired by Prof Claudia Robbi Sluter (University of Parana) has the responsibility of assessing the quality of submissions by applying a review system recommended by the ICA. A selection of submissions to the various publications including Journals, Book and Proceedings will follow together with feedback for authors on how to improve their submissions. We can expect a great programme with exciting contributions and sessions!

Our Brazilian colleagues, directed by Prof Paulo Menezes, are working hard and are very committed to deliver an unforgettable event. Check out the City Administration of Rio de Janeiro website (www.rio.rj.gov.br/web/ipp/exibeconteudo?id=50623 66), which reports on the recent ICA's Executive Committee visit and highlights the ICC 2015 as the city's important event in between the Soccer World Cup 2014 and the 2016 Olympic Games!

Prof László Zentai, ICA Secretary General and Treasurer, is already starting preparations for the General Assembly 2015. The General Assembly, which takes place every four years and gathers the ICA national members, is the deciding body of the ICA, thus all executive positions, commissions, changes to statutes or guidelines and selection of venue for the next General Assembly in 2019 can only be voted on then and there. The Secretary General is responsible for making sure, that all documents and information is available in due time, and that every decision making process is accurate, fair and unobscured. As the next term, 2015 to 2019, will be the most important for Cartography and ICA, we need once again committed colleagues that will make themselves available for the sake of our Association. We are looking forward to receiving nominations and the subsequent voting at the General Assembly!

In respect to publications I am most happy to announce that ICA has started its own scientific journal! The *International Journal of Cartography* is currently being shaped by the Editors-in-Chief William Cartwright and Anne Ruas in terms of defining its aims and scope, the Editorial Board and the review strategy. We expect the inaugural issues in 2015!



The ICA has established a new instrument to support individuals in advancing their career in Cartography and GIScience to the benefit of the ICA community – the ICA Research Scholarships. The aims of these Scholarships are:

 to foster academic research in Cartography and GIScience domains

president's report

- to establish contacts between young scientists and ICA Commissions
- to support young scientists to be able to actively contribute to ICA activities and events, such as International Cartographic Conferences
- to establish opportunities for young scientists within ICA publications and conferences

The goal of these grants is to stimulate young scientists and encourage them to undertake studies in Cartography and GISciences, and develop their careers in these fields. Applicants are responsible for choosing a mentor for their research from any ICA Commission. A letter of support from the proposed mentor must be submitted with the application. Please find

details at icaci.org/files/documents/reference_docs/2014-2015 research scholarship.pdf.

Please feel free to explore a whole range of other ICA activities, such as Commission reports and cartographic events, by visiting our website.

Georg Gartner | President | ICA

international map year 2015-2016



INTERNATIONAL MAP YEAR 2015-2016

This is the last update in the *ICA News* about the International Map Year (IMY) planning phase. During next two years, reports from various activities taking place around the world will be published together with a final report concluding the IMY. The IMY starts in January 2015, with an official launch at the International Cartographic Conference (ICC) in Rio de Janeiro in August, and it will end in December 2016. For IMY to become a success, the ICA national members are asked to organize the national map days or similar events. More about that later.

The IMY website – internationalmapyear.org – was published in June 2014. Invitation letters were sent out by the ICA in August 2014 to both national members and ICA commissions. The website contains detailed information on IMY and many suggestions and recommendations for organizing national map days. However, some member nations requested more information on how to participate and celebrate IMY, so we plan to expand and regularly update the IMY website.

In August 2014, ICA President Georg Gartner participated in a meeting of the United Nations Committee of Experts on Global Geospatial Information Management (UN-GGIM) at the UN headquarter in New York. There, on behalf of the Joint Board of Geospatial Information Societies (JBGIS), he presented a report on IMY. The report was received positively and IMY is now included in the program of the UN-GGIM as a valuable vehicle to promote the importance of maps and geoinformation. Since almost all national mapping organisations are members of the UN-GGIM, the news about IMY is already well spread.

In September 2014, Ferjan Ormeling and Bengt Rystedt, former Secretary General and former President of the ICA, visited Budapest to discuss the establishment and content of the IMY website. The technical and design support for the website has been arranged and regular updates are expected. While there, they

attended meetings of the ICA Commissions on Children and Cartography, and Digital Technologies in Cartographic Heritage.

In June 2014, a translation of the on-line book The World of Maps, available from the IMY website, into French and Spanish commenced. Both translations were truly a team effort. The French translation was supervised by a professional translator and coordinated by Francois Lecordix. The costs were paid by the French Cartographic Association and there is plan to print the book. The Spanish translation was produced by a professional translator and coordinated by Pilar Sánchez-Ortiz Rodriguez in collaboration with Antonio F Rodriquez and Laura Carrasco, all employees of the National Geographic Institute of Spain, which covered the costs for the translation.

A list of national members that have decided to participate in IMY celebrations is included on the website. Argentina was the first country to join, with Switzerland and Uganda joining shortly after. We hope that many more countries will sign up soon.

Promotion of the IMY is very important. The website plays a prominent role in disseminating accurate and useful information about IMY activities, but other means such as papers presented at meetings and conferences or advertisements and announcements published in different kinds of magazines are also encouraged. Many of these means have already been put to a good use with the next opportunity coming at the ICA session held during the International Federation of Surveyors (FIG) working week in May 2015. Even if the number of people attending the session might not be large, the information presented will get a wide circulation.

Finally, we are planning to have a plenary session on IMY at the ICC 2015 in Rio de Janeiro with ICA President Georg Gartner giving an introduction and an UN-GGIM representative presenting how the International Map Year promotes maps and geoinformation from the perspective of UN-GGIM.

Bengt Rystedt | Chair | ICA Working Group on International Map Year | Sweden ●

Launch of the International Map Year in Germany

In the wake of the successful International Cartographic Conference (ICC) 2013 in Dresden, the German Cartographic Society (DGfK) starts the activities for the International Map Year (IMY) with a New Year's reception in Berlin on 15 January 2015. The event, including an invited speech given by Professor Manfred Ehlers, will be the starting point for further initiatives on the occasion of the IMY. The Society aspires that all over the country individual regional event series will be arranged.

The regional branches of DGfK will organize numerous events while the scientific institutions will set up so-called science cafés as the focal point of their activities. The positive response of the public to the three late-afternoon science cafés during the ICC 2013 made the German Cartographic Society opt for further events of this type. In addition, the role of Cartography in everyday life shall be emphasized during other meetings, symposia and conferences, last not least during the 2015 German Cartographic Conference which will be organized together with INTERGEO® of DVW at Stuttgart Fair and Convention Centre. In fact, during the past INTERGEO® in Berlin in October 2014, a particular session entitled Mobile Future Now already highlighted the importance of geodata visualisation. The German Cartographic Society is positive that all these geographically distributed events will contribute to increasing the awareness and importance of cartography and cartographic products.

Manfred Buchroithner | German Cartographic Society | Germany ●



ica executive committee

President

Georg Gartner | Technische Universität Wien | *Austria*

Secretary General & Treasurer

László Zentai | Eötvös Loránd University | Hungary

Vice Presidents

Derek Clarke | Surveys and Mapping | South Africa

Menno-Jan Kraak | University of Twente | *The Netherlands*

Yaolin Liu | Wuhan University | China

Sukendra Martha | The Board of Geospatial Information | *Indonesia*

Paulo Márcio Leal de Menezes | Univesidade Federal do Rio de Janeiro | Brazil

Anne Ruas | Institut Français des Sciences et Technologie des Transports | *France*

Timothy Trainor | US Census Bureau | USA

Past President

William Cartwright | RMIT University | Australia

Editor ICA News

Igor Drecki | The University of Auckland | *New Zealand*

ica news contributions

Please send your contributions to

Igor Drecki | Editor ICA News | *i.drecki@auckland.ac.nz*

Postal Address

School of Environment The University of Auckland Private Bag 92019 Auckland 1142 New Zealand

Submission Deadlines

15 May for June editions

15 November for December editions

27th international cartographic conference 2015 rio de janeiro cont...

can be built, allowing an in-depth analysis of structures and patterns. A whole range of presentation forms is available nowadays, from maps on mobile phones all the way to geoinformation in the form of augmented reality. Finally, maps and other cartographic products are simply attractive. Many people like to use maps, to play with maps, for instance on the internet, or just want to admire them. We are currently witnessing a dramatic increase in the use of maps.

The ICC 2015 in Rio de Janeiro will be an opportunity to reflect on all these issues and more! It will gather cartographers and GIScience experts, government officials, commercial cartography representatives, academics and students of Geoinformation and related fields such as computer science, cognitive sciences or remote sensing, designers and artists, VGI and crowdsourcing activists. To sum up, it will be an event for all those who are interested in the relevance, the attractiveness and the contemporaneity of maps and cartography!

As the world authoritative body for cartography and GIScience, the International Cartographic Association is most pleased that Brazil, one of the most dynamic member nations of ICA, is taking the effort to host the ICC 2015. Given the fact that many prominent Brazilian and Latin-American organizations are dedicated to work on the success of this Conference, it is certain that this will be a wonderful event. For further information, please visit the Conference website at www.icc2015.org or send an email to christina@congrex.com.br.

The City of Rio de Janeiro

One of the major economic and cultural hubs of South America, the City of Rio de Janeiro sits at the heart of the Southeastern Region where 60% of the Brazilian GDP is generated. A cosmopolitan metropolis, known worldwide for its scenic beauty and its natural resources, the city provides a harmonious and agreeable environment for its inhabitants and visitors, for both leisure and work, which combined with its infrastructure, makes Rio an important center for commerce and services, with the advantage of a modern and diversified industrial sector. The City of Rio de Janeiro, which occupies an area of 1,261km², and has a population of over 5.85 million, recognizes that one of its main virtues is the kindness and hospitality with which its residents welcome all visitors.

The City of Rio de Janeiro receives annually more than 2 million foreign tourists, which makes it the most visited city in the country, with an approximate share of 33% of the total number of foreign tourists. Added to this more than 5 million Brazilian tourists visit the city per year. With its ample tourist infrastructure, Rio de Janeiro is ranked among the top destinations in the world in reception for cultural, commercial, technical and scientific events – fairs, symposia, congresses, conventions and exhibitions. Its exuberant natural resources include 90km of beaches, the Tijuca National Park, which includes the largest urban forest in the world, with 3,200ha of Atlantic Forest, the State Parks of Pedra Branca, Desengano and Chacrinha, covering an area of 48,500ha, and the Rodrigo de Freitas, Jacarepaguá, Camorim, Tijuca and Marapendi lakes and lagoons.

Christina Castello | Congrex do Brasil Ltda | ICC 2015 Local Organising Committee | Brazil

Rio de Janeiro (clockwise from top left): Corcovado Cristo Redentor; Praia de Botafogo; Tijuca National Park - Pedra da Gávea; Theatro Municipal | Photography Ricardo Zerrenner and Alexandre Macieira, RioTour



icc 2017

www.icc2017.org



The 28th International Cartographic Conference (ICC) will be held at the Marriott Wardman Park Hotel between 2-7 July 2017 in Washington, D.C., USA. The Local

Organizing Committee (LOC) has initiated a website that will be the host site for the ICC 2017 – www.icc2017.org. Planning is currently underway to develop a ICC 2017

exhibit booth for the 2015 ICA Conference Exhibition in Rio de Janeiro, Brazil. The LOC also is planning a reception for the ICA Executive Committee, National and Affiliate member delegates, and Commission Chairs during the ICC 2015 in Rio.

E Lynn Usery | Chair | ICC 2017 Local Organising Committee | USA ●

The Marriott Wardman Park Hotel, venue of the ICC 2017 in Washington D.C., USA



ica news map of the month 2014 exposé

www.icaci.org

The Map of the Month feature of the ICA website (icaci.org/map-of-the-month) continues to attract plenty of deserved attention. Included here are seven winning entries from the most recent International Cartographic Exhibition held at the ICA Conference in Dresden, Germany, in August 2013. From 3D maps to atlases for the blind and visually impaired, from geoportals to digital educational products, they all display wonderful and engaging cartography. Their variety is a testimony to the endless possibilities offered by our discipline and incredible creativity of cartographers involved. We hope you find these examples useful and inspirational.

In addition, the ICA website is continually maintained and updated, thanks to Manuela Schmidt and Felix Ortag, our ICA webmasters. Apart from regular items, several documents and features, including information about the upcoming ICC 2015 in Rio de Janeiro, have recently been updated.

Please visit the ICA website regularly for the latest news and information on upcoming cartographic events, to learn about our Association or to leave a comment. Your feedback is always welcome!

Igor Drecki | Editor ICA News | ICA



Circumpolar Health Atlas | University of Toronto Press | Canada

february



Collins World Watch | HarperCollins Publishers | United Kingdom



Tongariro National Park | Geographx Ltd | New Zealand

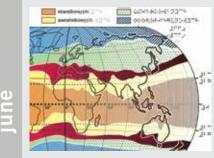


Back in Time, Géoportail | Institut Géographique National | *France*

ma



Physical Geography of Ukraine | State Scientific Production Enterprise "Kartographia" | *Ukraine*



Atlas of the World for Blind and Visually Impaired | Head Office of Geodesy and Cartography | Poland

july



Over the Edge in 3D: Death in Grand Canyon | Kenneth Field and Damien Demaj | *United Kingdom*

profiles

trisha moriarty



People often speak of the dichotomy of cartography, and this is exactly what appeals to me, the blending of artistic creativity, scientific construction and technology that goes

into map making. I came relatively late into cartography, having left an unfinished arts degree behind to work in the mining industry in a remote part of Western Australia. My first experience was updating underground mine plans and digitizing lithological logs for drill holes to enable 3D plots of the mine geology. This ignited my interest in spatial visualisaton of data to enhance our knowledge of the environment in which we exist. Consequently I completed a Diploma at a technical college and then a Bachelor of Science in Cartography at Curtin University of Technology, Perth. As a student I spent a lot of time working on large datasets. At different times immersed at depth in the topography of the Western Australian coastline and then subdivisions in the expanding metropolis of Perth.

I now work with the Geological Survey of New South Wales, having started in the cartographic section, I currently manage the online spatial information systems. The Geological Survey is progressive in exploring open source technologies, focusing on interoperability and accessibility in the delivery of both its raw data and interpretive geological knowledge. We are currently upgrading our delivery architecture, integrating disparate systems and databases to provide seamless access to the accumulated geoscientific knowledge of NSW, a challenging task due to the wide variety of data types and a diverse range of users. The greatest challenge is to deliver the system in the most sustainable form. My work encompasses all aspects of cartography, as I strive to find the right blend of aesthetics, functionality and performance in the delivery and visualization of spatial information.

Trisha Moriarty | Geological Survey of New South Wales | Australia | trisha.moriarty@trade.nsw.gov.

Grafton Area, Coastal Quaternary Geological Map, 1:100 000. This map is one of 13 maps produced from high-resolution digital mapping data of the coastal Quaternary deposits, conducted as part of the state government's Comprehensive Coastal Assessment project for New South Wales. For more information, please visit: www.resourcesandenergy.nsw.gov.au/geoproducts/details?editionid=35&productid=34.

profiles map

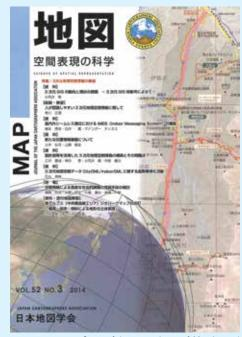
www.jmc.or.jp/gakkai/

Map is a quarterly journal of the Japan Cartographers Association founded in 1962, which currently has over 800 members. Our Association celebrated its 50th anniversary two years ago and we are now working on the 208th issue of the journal to be published at the end of the year.

For over half a century, the editorial staff has maintained the fundamental attitude to select well-balanced articles in each issue, because the field that we focus on is so wide; for instance, to publish both an article dealing with antique maps and another one describing a map projection that includes a lot of numerical formulae in the same issue. As every cartographer knows, a map is often created as the result of harmonization between art and science. About a decade ago, we established our motto – SCIENCE OF SPATIAL REPRESENTATION – and it is shown on the cover of every issue of our journal.

Our journal has two traditional characteristics. The first one are special issues on a certain topic, such as three-dimensional geospatial information, marine charts and maps, map from satellite imagery, geopark and map, biodiversity and map, a famous Japanese novelist and his imaginary map, and so on. These special issues are produced irregularly, usually after a lively discussion among the editorial staff.

The other feature is the attached map (or maps) included as a supplement in every issue. Almost all of attached maps are thematic and represent special subjects such as distribution of landslides, a reprinted map of China under Qing dynasty in 19th century, a topographic

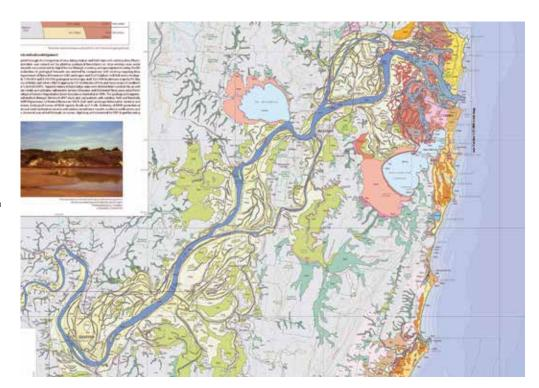


Cover of the recent issue of Map journal

map of the moon surface, and so on. These supplements are favourably received among association members, because it is generally difficult to get them and almost all members love to collect such rare products.

We are sorry to non-Japanese cartographers for the lack of information in English on our website; we are currently improving it and hope to provide information about our activities in English in the near future. However, English abstract of every original article that was issued by 2010 is available from the Japan Science and Technology Information Aggregator, Electronic (J-STAGE) at www.jstage.jst.go.jp/browse/jjca/.

Jun Sato | Editor in Chief | *Map*, Journal of the Japan Cartographers Association | *Japan* ●



profiles the british cartographic society

www.cartography.org.uk

The British Cartographic Society (BCS) celebrated its 50th anniversary in 2013. At the inaugural meeting in 1963 Brigadier D.E.O. Thackwell, then Vice-President of ICA, was elected as President of the Society. Programme and Publication committees were formed and it was decided to launch The Cartographic Journal (see ICA News, No 50, June 2008, p 7, for a full profile), with J.S. Keates as first editor. The Society rapidly grew and became the main focus for cartographic activities in the United Kingdom (UK) with a broad range of members from various sectors. The Cartographic Journal soon established itself as a leading journal internationally and is one of the ICA's endorsed publications.

Although the BCS came into existence soon after the formation of the ICA, until the mid 1990s, the UK adhering body for the ICA was the Royal Society – in effect the British academy for sciences - who represented the UK on all International Council for Science members and several other international scientific associations. Cartographic matters were in the hands of the Cartography subcommittee of the Royal Society's Committee for Geography, Following a review of the Royal Society's role in the 1990s, where there was an appropriate national subject society, the Royal Society passed on the responsibility for membership of international associations, and hence The British Cartographic Society became the UK member of ICA. The Cartography sub-committee became the UK Committee for Cartography (UKCC), technically a committee of BCS Council, but membership of the UKCC has always aimed to all of UK cartography, with representatives from government agencies, the industry, academia, map libraries and other societies. The chair of the UKCC is appointed by BCS Council and is normally also the UK National Delegate to ICA general assemblies. The UK have long had a very active role in the ICA, having had a President, several vice-presidents and a Secretary General of the Association. Currently there are 4 commission chairs and 6 vice-chairs from the UK.

Over its first two decades the BCS grew and established its reputation, both nationally and internationally. By its 21st anniversary it had grown to over 1000 individual members and 20 corporate members. The annual symposium had become a major feature of the cartographic calendar. The Society fully embraced the technologic revolution computers were bringing to cartography, with special publications such as Computers in Cartography in 1982, but by the end of the 1980s a dedicated GIS society was established - the Association for Geographic Information – and membership went into a slow decline. This trend was also reflected in the decline of cartographic education in the UK; there are now no technical or undergraduate programmes in cartography and only one MSc programme.

While the core of the Society was still very active, by the early part of this century it recognised the need to reach out more to the GIS community, many of whose newer entrants had no background in cartography. A series of Better Mapping workshops were held around the country, with leading cartographers taking participants through the principles of cartography and the importance of good design. These have been a great success and have seen re-growth of the Society from a low of around 600 members to having just recently passed to 700 mark. Better Mapping also inspired the publication of a small, inexpensive book in 2008, Cartography: an Introduction by M. Spence and J. Darkes, which has received excellent reviews, and has recently been reprinted. Plans are currently in hand for a new series of Better Mapping events.

While Better Mapping has addressed the industry, to reach out to a younger audience a recent initiative has been a series of workshops for schools entitled Restless Earth. Each of the sessions take a group of children through the process of responding to a natural disaster and show how important geospatial information and its appropriate presentation is to managing the responds to such events. These workshops are certainly inspiring young people to be interested

The British Cartographic Society

in maps which has to be positive for the future of cartography. The only problem is the demand from schools for these workshops!

To celebrate 50 years of the BCS, a magnificently illustrated book has been published celebrating maps over this period. Each year is illustrated by 2 or 3 maps highlighting national and international events. It is interesting not only to reflect on key events over this period, but also how they have been mapped and how cartographic styles have changed and developed.

The British Cartographic Society and UK cartography are very active and the future is bright for the role of cartography. We look forward to our next 50 years and are committed in our support of the ICA. For more information about the BCS and its activities, please visit our website.

David Forrest | British Cartographic Society | *United Kingdom* ●

Participants at the BCS 50th Anniversary dinner | Photograph courtesy of David Forrest



ica news 25 years ago...

This issue of *ICA News* reports on the ICA becoming a full member of ICSU (see President's report on pp 1-3). The piece below reminds us, amongst other things, that the process has started 25 years ago...

Igor Drecki | Editor ICA News | ICA •

ICA Newsletter, No 14, October 1989

Executive Committee Report

The ICA Executive Committee met over several days during the Conference [14th Technical Conference of the ICA, Budapest, Hungary, 17-24 August 1989] to discuss many important items.

The first item on the agenda was to welcome Professor Fred W. Christ as a new Vice President from FRG replacing the late Dr. W. Lichtner who died tragically during the year. President Taylor paid tribute to the work of Dr. Lichtner and the loss to world cartography.

Professor Christ was born in 1933 and studied cartography in Frankfurt. He was employed as a cartographer at several commercial enterprises and also at the Institute of Applied Geodesy in Frankfurt. Since 1979 he has been Professor at the Polytechnical College of Berlin (West) in the fields of topographic mapping and computer-assisted cartography. He is a member of the German Cartographic Society and a former Vice President.

President Taylor reported on a very busy and active year with travel to many countries promoting the Association. Both the President and the Secretary General attended a United Nations Regional Cartographic Conference in New York where ICA support was offered with programs for developing countries.

An agreement to promote cooperation was signed between ICA and PAIGH and it was reported that a request had been made to ICA for help with a seminar for African States.

The Association's application for membership in UNESCO is proceeding and all the necessary support and documentation required for its application for membership in ICSU has now been lodged. It is hoped that the application will be considered at ICSU's October meeting.

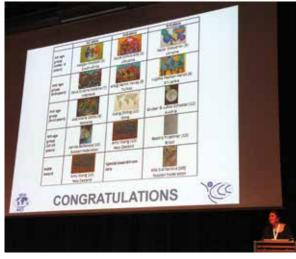
Affiliate membership of ICA has been offered to organizations involved with the founding of ICA in 1959 and the USGS, IGN and OS have responded positively. Other similar organizations have shown interest as well as some private firms. It is anticipated that this type of membership will add considerably to the strength and status of ICA.

D. T. Pearce, Secretary General / 7 September 1989

ica news children's map award 2015

The 2015 edition of the Barbara Petchenik Children's World Map Award was officially launched in October 2014. Following the tradition of setting a theme for two consecutive competitions, the current theme is the same as two years ago, i.e. *My Place in Today's World*.

The Award is open to children from all ICA member nations. Children from non-ICA member nations cannot participate in the competition, but according to the new rules adopted two years ago, they can send their entries to be displayed (alongside the competition entries) at the International Cartographic Exhibition to be organized during the 27th International Cartographic Conference



The winning entries of the Barbara Petchenik Children's World Map competition presented by Prof Necla Uluğtekin, Chair of the International Jury, at the ICC 2013 in Dresden, Germany | Photography Igor Drecki

(ICC) in Rio de Janeiro in August 2015. The entries will be collected in four age groups: under 6 years, 6-8 years, 9-12 years and 13-15 years (only children and young people under 16 years can participate). An international Jury will select a maximum of three winner entries by age group and the ICC 2015 participants will select a public award winner by casting their votes.


The invitation to participate in the 2015 edition of Barbara Petchenik Award, together with relevant documents, has been sent out to all national committees, the mailing list of the ICA Commission on Cartography and Children (CCC) and other interested persons by the ICA Secretary General László Zentai and Chair of the CCC José Jesús Reyes Nuñez. The call for participation was also published on the CCC Facebook page www.facebook.com/icaccc/, which was accessed by more than 230 people in the first two days since its release.

A full set of documents is available from the ICA (icaci.org/petchenik/) and the CCC websites:

- Letter of Invitation by ICA President Georg Gartner and Commission Chair Jesús Reyes (lazarus. elte.hu/ccc/pdf/invitation2015.pdf)
- Rules for the 2015 competition (lazarus.elte.hu/ccc/pdf/bpcrules2015.pdf)
- Parental permission form (lazarus.elte.hu/ccc/pdf/permission.zip)

Other relevant resources prepared to help teachers in organizing the competition in their class-rooms, as well as materials presenting the organization of the competition in different countries, are available from the Commission website and include:

- A teacher's introduction to the Barbara Petchenik International World Map Design Competition by Henry W. Castner (lazarus.elte.hu/ccc/bpc/bbpmc.htm)
- My Place in Today's World: The theme of the Barbara Petchenik International World Map Design Competition by Henry W. Castner (lazarus.elte.hu/ccc/bpc/bbpmc12.htm)
- Map projections: A collection of 32 graticules that can be used in the competition prepared by José Jesús Reyes Nuñez (lazarus.elte.hu/ccc/projections/index.htm)
- Video about the Barbara Petchenik Competition 2013 in South Africa by Elri Liebenberg (www.youtube.com/watch?v=mPvKTELblu8&feature=autoshare)
- Presentation about the organization of the Barbara Petchenik Competition 2011 in South Africa by Elri Liebenberg (lazarus.elte.hu/ccc/pdf/southafrica2011.pps)
- Paper about the organization of the Barbara Petchenik Competition in Indonesia presented by Rizka Windiastuti at the Joint ICA Symposium in Orleans, USA in 2011 (lazarus.elte.hu/ccc/pdf/windiastuti.pdf)



All entries will be digitised and stored in the Archives and Research Collections at Carleton University Library, Canada, and publicly accessible from the Library's website (children.library. carleton.ca), together with all other entries submitted to the competition since its beginning in 1993.

José Jesús Reyes Nuñez | Chair | ICA Commission on Cartography and Children | *Hungary*

Frontpiece of the *Children Map Their World* website at Carleton University Library | *Image courtesy of José Jesús Reves Nuñez*

reports ica commissions

Art and Cartography

artcarto.wordpress.com/

The ICA Commission on Art and Cartography, in collaboration with the ICA Commission on Maps and Society, is organising a workshop prior to the upcoming 27th International Cartographic Conference in Rio de Janeiro. This workshop entitled Mapping Ephemeralities / Ephemeral Cartographies will take place on 21-22 August 2015 at the University of the State of Rio de Janeiro. The goal of this workshop is to provide an intellectual and creative space to share different ideas and methodologies about mapping evanescent elements such as memories, stories, sensations and perceptions about places, as well as a practical environment to learn how some of these methodologies and technologies can be used and adapted for designing (online) maps of ephemeral phenomenon. Throughout this workshop we hope to involve the participants into some data collection activities and to use these data to design an online collectively-made map of the ephemeralities of the Maracana neighbourhood in Rio de Janeiro. For more details, please visit artcarto.wordpress. com/2014/11/10/mapping-ephemeralities/.

We are also in the process of organizing other events during the ICC 2015; more news soon...

Sébastien Caquard and Barbara Piatti | Chairs | ICA Commission on Art and Cartography | Canada / Switzerland

Cartography and Children

lazarus.elte.hu/ccc/ccc.htm

Meeting in Riviera, Bulgaria

The ICA Commission on Cartography and Children (CCC) held a meeting at the Bulgarian Riviera during the 5th Jubilee Conference on Cartography and GIS on 16 June 2014. The guests of honour included Barbara J Ryan, Secretariat Director of the inter-governmental Group on Earth Observations (GEO) and Michael Gould, Global Education Manager of Esri.

In the first part of the meeting, Jesús Reyes summarised the main Commission's activities since its last meeting at the ICC 2013 in Dresden, August 2013. Topics, such as publications, international contacts, organization of the Barbara Petchenik Competition and plans for future meetings and events were addressed in his presentation. One of the main proposals related to the Barbara Petchenik Competition was to begin an exchange of opinions and ideas on how to improve the cartographic quality of entries, particularly in the 13-15 years group. The initial proposal is



Drawings of Bulgarian Children displayed at Riviera meeing | Image courtesy of José Jesús Reyes Nuñez

to start a discussion using e-mail, the Commission's Facebook profile and blog page during the first half of 2015 and then summarise received comments at the CCC next meeting during ICC 2015 in Rio de Janeiro in August 2015.

Meeting participants were also informed about the current status of the next two publications edited by members of the Commission. The first is a book related to the last Barbara Petchenik Award – The World as Seen by Children, containing a selection of 100 drawings from the competitions organized in 2009 and 2011, to be published by the Chinese Sinomaps Press Publishing House. The second is another book Children Map the World Anniversary Edition, which will be published by Esri Press and contain 50 drawings from the 2013 competition and a selection of 20 drawings from the period 1993-2011 that were never published before. In this way Esri Press and ICA wish to commemorate the first 20 years of the competition.

A short report sent by Springer Publishing House about the book *Maps for the Future:* Children, Education and Internet published as a collaboration of three ICA Commissions in January 2012 was also presented. According to the report, the eBook version had 627 chapter downloads in 2012 and the number of chapter downloads increased to 3738 in 2013. This is a total of 4365 chapter downloads on the SpringerLink website, placing the book in the top 50% most downloaded eBooks in the Springer eBook Collection!

The second part of the meeting was devoted to an interesting and engaging presentation by Shimshon Livni, Kaye College of Education, Israel, who introduced his new e-textbook entitled *On the way from the Globe to the Maps of our land.*

All participants had the opportunity to visit the exhibition displaying a selection of Bulgarian drawings submitted to the previous Barbara Petchenik Competitions. This initiative gave us an opportunity to appreciate high quality of national entries that missed out on the international competitions.

Meeting in Budapest, Hungary

The Commission met in Budapest, Hungary in the morning of 3 September 2014, as one of the pre-event activities of the 9th ICA Workshop on Digital Approaches to Cartographic Heritage (4-5 September 2014). It was a joint meeting with the ICA Commission on Planetary Cartography and the ICA Working Group on International Map Year. The meeting provided opportunity to exchange general information on activities during the last 12 months.

The programme began with a presentation by Bengt Rystedt, Chair of the ICA Working Group on the International Map Year (IMY), who gave an overview of activities associated with the organization of IMY, including introduction to a dedicated website (internationalmapyear.org).

Next, Henrik Hargitai, Chair of the ICA Commission on Planetary Cartography, introduced the *Planetary Map Series for Children,* a collection of beautiful maps designed especially for children, which are planned to be printed in poster format. Currently two maps are completed – Mars and the Moon, which were presented by the author and graphic designers. This part finished with a reported on the work undertaken by the Commission since ICC 2013.

Finally, Jesús Reyes, Chair of the ICA Commission on Cartography and Children, talked about Commission activities and announced that the Barbara Petchenik Competition 2015 will be dedicated to the International Map Year.

José Jesús Reyes Nuñez | Chair | ICA Commission on Cartography and Children | *Hungary*

ICA Commission on Cartography and Children meeting in Budapest | Image courtesy of José Jesús Reyes Nuñez



reports ica commissions cont...

Cartography in Early Warning and Crisis Management

Participation at InterGeo, Istanbul, Turkey

On 28 April 2014, Milan Konečný, Chair of the ICA Commission on Cartography in Early Warning and Crisis Management, together with other Commission members, attended the InterGeo Conference in Istanbul, Turkey. On behalf of the Commission he delivered a paper entitled Early Warning and Crises/Disaster Management in Big Data Era: The Role of Modern Cartography.

Seminar in Riviera, Bulgaria

The Commission organised a European Union Seminar on Early Warning and Crisis Management at the 5th Jubilee International Conference on Cartography and GIS in Riviera, Bulgaria, 15-21 June 2014. The main topics discussed at the Seminar included:

- European concepts for Crises Management (CM) and Early Warning (EW)
- Visualization of geodata and geoinformation in CM and EW
- · User needs and context mapping
- From discovery to full interoperability in CM and FW
- SDI and CM: INSPIRE influence
- Speaking the Same Language semantic aspects of CM
- Sensor mapping for EW and CM
 Milan Konečný delivered a paper on How To
 Develop Cartography Potentials in Early
 Warning and Crises Management in Big Data
 Era, while the Commission Co-chair Christophe
 Lienert presented a paper entitled Environmental Data Visualisation EnVIS Linking Realtime Sensor Data with Spatial Data Infrastructures for Web-based Visualization.

Meetings in Beijing, China

The Commission participated in the IRDR and CODATA events in Beijing, China, between 7-9 July 2014. Milan Konečný delivered a paper BIG DATA Potentials in Early Warning and Crises Management.

The Commission was also represented at the EU-China Disaster Risk Management Conference, part of a high level project guaranteed by the EU commissioner and Chinese government, which was held in Beijing, 28-29 September 2014. Milan Konečný propagated the Commission's research agenda and delivered an address BIG DATA Concept and Potential Influence for Crises Management.

Future Plans

Commission's immediate plans include:

• finalising Proceedings from the International Workshop held in Wuhan, China (see *ICA*

News, No 62, June 2014, pp 11-12 for a report) and application of their registration on the Web of Science

- · finalising the Commission website
- preparing for the upcoming events, including participation in the 3rd World Conference on Disaster Risk Reduction in Sendai, Japan (14-18 March 2015), Interexpo Geo-Siberia in Novosibirsk, Russia (20-22 April 2015), participation in Geospatial World Forum in Lisbon, Portugal (25-29 May 2015), and ICC 2015 in Rio de Janeiro, Brazil (23-28 August 2015).

Milan Konečný | Chair | ICA Commission on Cartography in Early Warning and Crisis Management | Czech Republic ●

Cognitive Visualization

www.geo.uzh.ch/microsite/icacogvis/

Commission Activities

In February, along with several other ICA Commissions, a number of members of the ICA Commission on Cognitive Visualization participated in the 2014 CartoCon Conference, a splendidly organized and convivial event spearheaded by Jan Brus, Alena Vondráková and Vít Voženílek from Palacký University in Olomouc, in the Czech Republic. There was the opportunity to meet many Czech cartographers and to explain the work of our Commission, along with extending an invitation to join our Commission. Conference proceedings *Modern Trends in Cartography* containing selected papers from this event have been published by Springer.

In April of 2014, we sponsored and helped to organize several sessions entitled *Cognition*, *Behaviour and Representation* at the Annual Meeting of the Association of American Geographers in Tampa, Florida, USA. Two members of our Commission, Rob Roth and Anthony Robinson, have been hard at work editing a special issue resulting from papers given in these sessions in the open access journal *Cartographic Perspectives* (www.cartographicperspectives.org/).

A second special issue that is a result of an event we helped to organize along with the ICA Commission on GeoVisualization in Hamburg, Germany in March 2013 has resulted in a special issue of the *International Journal of Geographical Information Science* (Vol 28, No 10, 2014).

Finally, we have spent the second half of 2014 focused on organizing our pre-ICC 2015 Commission events. In collaboration with the ICA Commission on Use and User Issues, the Commission on GeoVisualization and our local host (and Commission member) Claudia Robbi Sluter, we are going to hold two one-day events at the Paraná Federal University (UFPR) in

Curitiba, Brazil. We will be holding a tutorial day for postgraduate students and early career researchers on Thursday 20 August 2015 (schedule to be published soon).

On Friday 21 August, we will hold a workshop that aims to take the first steps at defining a research agenda for interactive cartography. We invite participation from all interested members. The first chances to have input into these discussions starts this month, with one-paragraph suggestions on what you think the 'big problems' in interactive cartography are. Please participate! Details are available on our website.

On Saturday 22 August, we will organize a social event for commission members to get a chance to explore Curitiba, a city well known world-wide for its emphasis on urban planning, bus rapid transit and sustainability, among other things.

Amy Griffin | Vice Chair | ICA Commission on Cognitive Visualization | *Australia*

Digital Technologies in Cartographic Heritage

xeee.web.auth.gr/ICA-Heritage/

Workshop in Budapest, Hungary

The 9th International Workshop on Digital Approaches to Cartographic Heritage organized by our Commission was held in Budapest, Hungary, 4-5 September 2014, at the National Széchényi Library, where Workshop participants were greeted by its Director and the staff of this outstanding Library. The Budapest event was superbly organized by colleagues from the Cartography Department of the Eötvös Loránd University, one of the Commission's six supporting institutions, headed by the ICA Secretary General László Zentai.

78 participants from universities, research institutions, libraries, archives, museums and private entrepreneurship attended the event, representing 16 countries. 42 papers were presented in six sessions covering issues related to theoretical concepts and contexts in cartographic heritage; map collections, digital

György Danku (centre) presents a rare cartographic item from the National Széchényi Library collection, with Eszter Kiss (left) and Carme Montaner, the Commission Vice Chair | Photograph courtesy of Evangelos Livieratos



reports ica commissions con

libraries, archives and the web; map projections and georeferencing; digitisation and digital representation; digital analysis and interpretation of historic maps; visualization, interpretation and publishing; digital processing and map content (see xeee.web.auth.gr/ICA-Heritage/2011_2015/Budapest2014/Programme. htm for the complete list of papers). Following the tradition established at the first International Workshop in 2006, a selection of papers will appear in the international web journal e-Perimetron (www.e-perimetron.org).

Evangelos Livieratos, Commission Chair, presented new perspectives on expanding the concept and context of cartographic heritage in the digital domain. He also referred to the recent developments concerning the cooperation between the Commission and the Map and Geoinformation Curators (MAGIC) Group (xeee. web.auth.gr/ICA-Heritage/MAGIC). New schemes were described for the design and development of conceptually and technologically innovative strategies, models, mechanisms, tools and actions embedded into the digital manifold, for the transformation and congruousness of an important component of cultural heritage, including that of cartographic heritage ecosystems dealing with the management, implementation and a broader dissemination of cartodiversity legacy assets in the networked world (xeee.web.auth.gr/ICA-Heritage/Budapest 2014.htm).


During the Workshop, the National Széchényi Library organized an interesting visit and presentation of its historic map collection containing rare maps, globes and atlases.

Participation at Greek Cartographic Conference in Patras, Greece

Our Commission supported the ICA endorsed 13th Greek Cartographic Conference held in Patras, 22-24 October 2014, organized by the Hellenic Cartographic Society (HCS). HCS celebrated 20 years of the national conferences and the ICA President Georg Gartner honoured Evangelos Livieratos, the founder of the Society in 1993, at this event.

Future Plans

The Commission has already announced its 10th Jubilee International Conference and Workshop on Digital Approaches to Cartographic Heritage to be held in Corfu, Greece between 27-29 May 2015. It is organized in cooperation of the History Department of the Ionian University, one of the Commission's six supporting institutions. The meeting will also offer an optional 6-hour intensive course Georeferencing for Non-experts aimed at scholars and students in digital humanities dealing with historical maps, their reading and historical research, as well as their use in analysis and interpretation. The course will also be of interest to map curators, map librarians



The 10th Jubilee International Conference and Workshop on Digital Approaches to Cartographic Heritage poster

and relevant professionals. Digital transformations of historical maps, georeferencing alternatives and good practice with actual examples are among the topics covered by the course. For more information regarding the Conference, including call for papers and pre-registration, please visit xeee.web.auth.gr/ICA-Heritage/Corfu 2015.htm.

The Commission will be organizing a meeting at the ICC 2015 of Rio de Janeiro, presenting its work and activities, as well as the experiences from the recent cooperation with the MAGIC Group, which joined the Commission in May 2014.

Evangelos Livieratos | Chair | ICA Commission on Digital Technologies in Cartographic Heritage | *Greece*

Generalisation and Multiple Representation

generalisation.icaci.org/

Workshop in Vienna, Austria

This year, the Commission's traditional annual International Workshop was organised together with the Austrian Federal Office for Meteorology and Surveying and facilitated by Markus Jobst. A special focus was on *Integration, Filtering and Abstraction of User Generated or Multi-Source Spatial Content.* Further details are available from the workshop website generalisation.icaci.org/index.php/prevevents.

One of the findings from the Workshop was a need to further explore the application of ontologies as a way of modelling various aspects of the generalisation process.

Upcoming Workshop in Paris, France

Great progress has been made in recent years in automatic generalisation for map production. However, to extend this progress into on-demand and thematic mapping it is necessary to capture the semantics of generalisation. The representation in an ontology of geographic features and the semantic and spatial relations between them, along with concepts such as generalisation operators and algorithms, will enable higher levels of reasoning about the domain and thus support greater sophistication in automation.

The aim of the Workshop is to encourage collaboration in the development of such an ontology. This will be achieved by identifying the relevant skills within the community, ontology design methodologies, potential tools, and potential use cases. The Workshop will also include a Web Ontology Language (OWL) tutorial based on Protégé. By the end of the Workshop we hope to have agreed on a method for the development of the ontology, including tools and standards, and to have identified groups to work on particular tasks.

The ICA Commission on Generalisation and Multiple Representation will organise the 1½-day meeting in Paris, France, 26-27 March 2015. The workshop will be hosted by the Institut National de l'Information Géographique et Forestière (IGN). For more information, please visit the Workshop website at generalisation.icaci.org/index.php/nextevents.

Future Plans

Further activities will include a Workshop with the ISPRS Working Group WGII/2 (Multi-dimensional Spatial Data Representations, Data Structures and Algorithms); they will join us in the organisation of the Rio de Janeiro Workshop prior to the ICC 2015. We might join in the organisation of a Workshop at the next ISPRS congress (2016) on a theme that links representation of spatial data with spatial ontologies.

Dirk Burghardt | Chair | ICA Commission on Generalisation and Multiple Representation | *Germany*

Participants of the Generalisation Workshop at Austrian Federal Office for Metrology and Surveying in Vienna 2014 | Photograph courtesy of Dirk Burghardt



reports ica commissions cont...

Geospatial Analysis and Modeling

sites.google.com/site/commissionofica/

Tutorial in Vienna, Austria

The ICA Commission on Geospatial Analysis and Modeling conducted a tutorial on *Scaling or Fractal Analysis of Geographic Information in the BIG Data Era* at GIScience 2014 in Vienna, Austria, 23 September 2014. The participants were a mix of senior and young researchers. All the materials are available online from sites. google.com/site/giscience2014tutorial/.

Future Plans

The Commission is working on a special issue of the *International Journal of Geographical Information Science* on big data and complexity science.

The other planned activity is the International Conference on Location-based Social Media in Athens, Georgia, USA, 13-14 March 2015 (research.franklin.uga.edu/iclsm/). In the era of big data, increasingly sizeable datasets come from social media, particularly locationbased social media, in the form that is widely known as user-generated contents. Many social media datasets are made available at the finest spatial and temporal scales. The availability of such data creates unprecedented opportunities for researchers to uncover what were previously hidden in the era of small data. What kind of new research questions may be addressed with the available social media data? What are the social, ethical, and political implications of the wide use of social media platforms and the availability of such data? Particularly, what can geographers, GIScientists, and social scientists in general, contribute in response to the unique research opportunities and challenges with social media data?

This Conference is designed to bring together researchers from various fields and perspectives to share ideas and findings of their research related to social media data. The aim is to provide a forum for participants to reflect upon what has been accomplished and to discuss what can be pursued in the future. We look forward to your participation.

Bin Jiang and **Xiaobai Yao** | Chair / Vice-chair | ICA Commission on Geospatial Analysis and Modeling | Sweden / USA

Map Design

mapdesign.icaci.org/

Commission Activities

The focus of the Commission's work for the second half of 2014 has been the continuation of the *MapCarte* initiative. *MapCarte* is a daily

blog post on the Commission's web site that highlights great historical and contemporary cartographic design. This is the first collection of its type and goes beyond simply posting an image. Its content curated by cartographic experts. It also provides a brief accompanying commentary that explores the work in map design terms, noting its general importance to cartography as well as how we can see and learn from the inherent design decisions.

The Commission was represented at the GeoCart'2014 Conference in Auckland, New Zealand in September as Kenneth Field delivered a keynote address that focused on the work of the Commission and the value of map design going forward. He also won a prestigious award at the GeoCart cartographic exhibition for his Socio-Economic Tectonics map that explored new ways of visualizing thematic data. This was followed up by a talk to students at RMIT University in Melbourne, Australia that again explored map design and showcased the work of the Commission.

Bernie Jenny represented the Commission at the FOSS4G Conference in Portland, Oregon in September where, alongside other researchers, his *Plan Oblique Europe* map won the People's Choice and Most Unique awards. The same map also won the NACIS Student Dynamic Map Competition.

The Commission was represented at the AutoCarto 2014 and North American Cartographic Information Society (NACIS) meetings in Pittsburgh, Pennsylvania in October by Kenneth Field and Bernie Jenny. We promoted a joint activity to promote the NACIS Atlas of Design Volume II as part of the MapCarte series for the week. The blog posts showcased excellent examples of contemporary design that were published in the atlas. Kenneth Field was also the lead writer for the Atlas of Design.

Kenneth Field delivered a keynote to the International Map Industry Association (Americas) meeting in Denver, Colorado in November on how design has become of importance in the changing face of map-making. He also delivered a keynote to the Geospatial Science Research_3 on a similar theme in early December as well as a public lecture on the design of the London Underground map.

Alexander Kent and co-author Peter Vujakovic are in the initial stages of preparing a Handbook on Cartography in which Design will feature as a core component. Kenneth Field will be a contributing author.

Kenneth Field and William Cartwright have a paper published in the last issue of *The Cartographic Journal* in 2014 on the design of the *London Underground* map and its use and exploitation in cartography, design and marketing.

Kenneth Field is in discussions with Esri Press (along with Damien Demaj) for the development of a new textbook on cartography focusing on design and the intersection of map-making with other design environments.

Kenneth Field | Chair | ICA Commission on Map Design | *USA* ●

Map Projections

ica-proj.kartografija.hr/

Meeting in Riviera, Bulgaria

The first meeting of the ICA Commission on Map Projections (CoMP) in 2014 was held at the 5th International Conference on Cartography and GIS in Riviera, Bulgaria, 15-21 June 2014. The conference was organised by the Bulgarian Cartographic Association, ICA and University of Architecture, Civil Engineering and Geodesy, Sofia, Bulgaria. Prof Milan Konečný was the President of the International Organizing Committee and Prof Temenoujka Bandrova was the President of the Local Organizing Committee.

It was an excellent conference with many participants from all over the world. The Commission meeting was attended by ten participants. After a welcome and short introduction, Miljenko Lapaine, Commission Chair presented a report, including an update on the book *Choosing a Map Projection*, which is being prepared. Then, he presented a new tool for visualizing distortions in cylindrical map projections which is available from the Commission website. The meeting finished with the announcement of places and dates for future Commission meetings.

Meeting in Pittsburgh, PA, USA

Miljenko Lapaine conducted a meeting of the Commission at the AutoCarto 2014 Conference in Pittsburgh, Pennsylvania, United States, on 5 October 2014. He provided a welcome and short introduction followed by a report of Commission activities, including the status of the Commission book Choosing a Map Projection, edited by Miljenko Lapaine and E Lynn Usery. He also reported on the Map Projection of Mappa Mundi by Leonardo da Vinci and Visualization of Distribution of Distortions in Cylindrical Map Projections. Bojan Šavrič, Oregon State University, presented research on an Aspect-adaptive Cylindrical Projection and The Real-time Projection of Video and Raster Data for Web Maps. E Lynn Usery, United States Geological Survey presented Map Projections using Parallel and Supercomputers and Mike Finn, United States Geological Survey concluded the Commission meeting presentations with pRasterBlaster - A Parallel Implementation for Map Projection. The Commission meeting ended with open discussion including plans for proposing the Commission to continue in the

reports ica commissions cont...



Participants of the ICA Commission on Map Projections meeting in Pittsburgh, Pennsylvania | Photography Eric Anderson

next term 2015 to 2019 at the ICA General Assembly in Rio de Janeiro, Brazil, in August 2015. Miljenko Lapaine of Croatia will be proposed as Chair with Keith Clarke of the United States as Vice-chair.

The Commission also conducted a special technical session of the AutoCarto 2014 Conference on 7 October 2014 including five papers on map projections:

- Revisiting the Mercator influence on Global-Scale Cognitive Maps: Studies from a Web Mercator World by Sarah E Battersby, University of South Carolina and Daniel R Montello, University of California at Santa Barbara
- Snyder's GS50 Projection for the Mapping of all 50 United States by Keith C Clarke, University of California at Santa Barbara
- Map Projection Education in World Atlases:
 A Survey by Fritz Kessler, University of Kentucky
- Azimuthal Projection with 3 Standard Parallels by Miljenko Lapaine, University of Zagreb
- User Preference for World Map Projections by Bojan Šavrič, Bernhard Jenny and Denis White, Oregon State University

Meeting in Zagreb, Croatia

The third Commission meeting in 2014 was held on 11 October, within the 10th Jubilee Cartography and Geoinformation conference in Zagreb, organized by the Croatian Cartographic Society. Miljenko Lapaine reported on the Commission activities during a special session on map projections. After that, he presented his papers on azimuthal projection with three standard parallels and visualization of distribution of distortions in cylindrical map projections. Ž Tutek held a lecture on the application of 2D bisection method for the inverse Winkel Tripel projections.

Future Plans

The next meeting of the ICA Commission on Map Projections is planned for the 10th

Conference and Workshop on Digital Approaches to Cartographic Heritage organized by the ICA Commission on Digital Technologies in Cartographic Heritage in Corfu, Greece, 27–29 May 2015. The meeting of the ICA Commission on Map Projections will take place on Friday, 29 May 2015 at 17:00 at the Ionian University Aula Magna – Ionian Academy in the historical centre of Corfu. The meeting is open to everyone. Welcome!

Miljenko Lapaine and E Lynn Usery | Chair / Vice Chair | ICA Commission on Map Projections | Croatia / USA

Mapping from Remote Sensor Imagery

mailer.fsu.edu/~xyang/ica/

Commission Activities

A major project of the ICA Commission on Mapping from Remote Sensor Imagery in the last couple of years is to produce an edited book with a collection of research papers discussing the development and use of remote sensing and geospatial information technologies in environmental change studies. The book *Monitoring and Modeling of Global Changes: A Geomatics Perspective* is edited by Jonathan Li and Xiaojun Yang, Vice Chair and Chair of the Commission respectively. We have now completed the peer review process and forwarded the final version of the manuscript to the publisher (Springer).

Yifang Ban, Vice Chair of the Commission, from Sweden's Royal Institute of Technology (RIT) is playing a critical role in planning and organizing the Annual Symposium of European Association of Remote Sensing Laboratories that will be hosted by RIT in June 2015.

Finally, Jan Feranec, Vice Chair of the Commission, from Slovakia Academy of Sciences has completed a book chapter that offers an overview of landscape changes in Central Europe. The chapter is entitled *Land* cover and land use change in Eastern Europe 1990-2010: Impacts of the breakup of the Soviet Union. The book is scheduled to be published by Springer.

Xiaojun Yang | Chair | ICA Commission on Mapping from Remote Sensor Imagery | USA ●

Maps and the Internet

maps.unomaha.edu/ica/

Commission Activities

The ICA Commission on Maps and the Internet is sponsoring the International Symposium on Cartography in Internet and Ubiquitous Environments, 17-19 March 2015 in Tokyo, Japan (ubimap.csis.u-tokyo.ac.jp/index.php/top-ciu2015). Selected papers from this symposium will be published as a book in the ICA series of Springer's Lecture Notes in Geoinformation and Cartography.

On 21 and 22 August 2015, prior to the International Cartographic Conference in Rio de Janeiro, the Commission is holding a joint workshop with the ICA Commission on Education and Training in Curitiba, Brazil. This workshop is for anyone interested in Internet mapping and educational cartography issues. Researchers are welcome to present papers on their latest research idea and works. The ICA Commissions on Map Use and User Issues, and Cognitive Visualization are also meeting at the same location in Curitiba, Brazil, We welcome individuals to attend any combination of sessions at both workshops. Selected works presented at the workshop will be combined into a book for the ICA series of Springer's Lecture Notes in Geoinformation and Cartography. For more information, please visit the Commission website.

The Commission is looking to create a new membership directory. We invite all new and longtime friends of the Commission to sign up on the membership tab of our website. By adding your name to the membership list you will receive the latest correspondence from the Commission. In addition to the new membership list, the Commission on Maps and the Internet would like to expand its list of topics and individuals to lead active learning workshops all around the world. If you are interested in adding your name and specific workshop topics to the list, please contact Rex Cammack, Commission Chair, at rcammack@unomaha.edu

We are looking forward to seeing you at our meetings in Japan and Brazil.

Rex Cammack | Chair | ICA Commission on Maps and the Internet | USA

reports ica commissions



Participants of the ICA Commission Workshop on Theoretical Cartography and Geo-Information Science in Beijing, China
| Photograph courtesy of Peter Jordan

Theoretical Cartography

Joint Workshop in Beijing, China

A joint commission workshop on Theoretical Cartography and Geo-Information Science in Beijing organised by the ICA Commission on Theoretical Cartography, the ICA Commission on Atlases and several Chinese Society commissions was held in Beijing, 17-19 October 2014. More than 30 commission members and participants from Austria, Czech Republic, India, Columbia, Hong Kong and China attended the Workshop. Prof Liu Yaolin and Dr Lu Feng welcomed the participants on behalf of the ICA Executive Committee and the local hosts respectively, while Prof Peter Jordan addressed the audience on behalf of the ICA Commission on Atlases.

The Workshop took place in the Institute of Geographical Sciences and Natural Resources Research, Chinese Academy of Sciences, which is traditionally one of the strongest cartographic institutes in China. During the Workshop, a total of 13 oral presentations were given with topics covering ethnic cartography, cartographic language, smart spatial computing, spatial shape cognition, map semiotics, geographic research functions of atlases, national economic mapping, spatial cognition based on an online atlas, resource mapping for animal husbandry, semantic classification of multisource POIs, cognition and emergency response, GIS education and GIS industry.

The event has brought together cartographers from universities, research institutes and businesses across continents to present status and perspectives of theoretical cartography and atlas design.

Future Plans

The Commission on Theoretical Cartography is planning a joint workshop with the ICA

Commissions on Ubiquitous Mapping and Maps and Internet at the University of Tokyo, Japan, 17-19 March 2015. We are also planning a pre-ICC 2015 gathering in Brazil.

Peter Jordan and **Du Qingyun** | Chairs | ICA Commission on Atlases / ICA Commission on Theoretical Cartography | *Austria / China*

Ubiquitous Mapping

http://www.ubimap.net/

International Symposium in Tokyo, Japan

The ICA Commissions on Ubiquitous Mapping, Maps and the Internet and Theoretical Cartography, together with the Japan Cartographers Association and the Center for Spatial Information Science, the University of Tokyo are organising the International Symposium on Cartography in Internet and Ubiquitous Environments in Tokyo, Japan, 17-19 March 2015. Due to the emergence of information technology, maps are more useful and essential in our lives. Maps can be regarded as a basic need in this new services-based world of Internet and Ubiquitous Environments. This symposium focuses on rethinking the concept of maps, mapping and Cartography from theoretical, pragmatic and technical viewpoints in this changing information environment. The programme will include oral and poster presentations about web, mobile and ubiquitous mappings. A book with selected papers from the Symposium will be published in the Springer ICA series of the Lecture Notes in Geoinformation and Cartography.

For more information, please visit the Symposium website at ubimap.csis.u-tokyo. ac.jp/ciu2015/.

Masatoshi Arikawa | Chair | ICA Commission on Ubiquitous Mapping | *Japan* ●

Use and User Issues

www.univie.ac.at/icacomuse/

Commission Activities

Rejuvenation ahead! At the 16th General Assembly of the ICA in Rio de Janeiro, the second 4-year term of the Commission on Use and User Issues comes to an end. During these eight years, the Commission was highly successful in meeting its terms of reference, particularly in involving more young (PhD) researchers in all commission activities. A logical consequence of this policy is that the "older" members who maintained the Commission's core group for eight years will now withdraw and make room for younger members. There is no doubt that the Commission needs to continue its work into the future. As we witness an exponentially growing increase of interest in use and user issues and related research, these days most of the Commission's attention is focused on formulating up-to-date terms of reference and establishing a new Commission core group. Please contact us if you want to be involved in this process.

The Commission is preparing for yet another successful contribution to the International Cartographic Conference (ICC 2015) in Rio de Janeiro. We will assist in moderating the oral and poster sessions on use and user issues and have open and business meetings. We also hope to welcome many colleagues at the pre-ICC 2015 Workshops which we coorganize at the Federal University of Paraná in Curitiba, Brazil, from 20 to 22 August 2015. Curitiba is not too far from Rio de Janeiro and the airfare is very cheap.

The two workshops are of a completely different nature, they both last one day and will be held one after the other. The first Workshop is meant for researchers and students who want to know more about *How to Design and Conduct User Studies*. It will take place on 20 August and will be organized together with the ICA Commission on Cognitive Visualization.

The central theme of the second Workshop is *Envisioning the Future of Cartographic Research*. We will be focusing on the Research Agenda that relates to use and user issues with, hopefully, as many interested researchers and students as possible. The discussion will not follow the traditional format of presentations and questions but assume an active participation of all present. The Workshop is planned for 21 August and will be organized together with the ICA Commissions on Cognitive Visualization and on GeoVisualization. For more information, please visit www.geo.uzh.ch/microsite/icacogvis/icc15 ef.html or our website.

For Saturday, 22 August various other activities are planned.

Corné van Elzakker | Chair | ICA Commission on Use and User Issues | *The Netherlands* ●



Participants of the 5th Jubilee International Conference on Cartography and GIS in Riviera Resort, Bulgaria | Photograph courtesy of Temenoujka Bandrova

5th International Conference on Cartography and GIS

The Bulgarian Cartographic Association, the International Cartographic Association (ICA) and the University of Architecture, Civil Engineering and Geodesy in Sofia organized the 5th Jubilee International Conference on Cartography and GIS in Riviera Resort near Varna, Bulgaria from 15 to 20 June 2014.

The Conference was attended by 170 colleagues from 42 countries, including representatives of the ICA Executive Prof László Zentai, Secretary General and Treasurer and Prof Paulo Menezes, Vice President, as well as the ICA Commission Chairs Prof Milan Konečný (Cartography in Early Warning and Crisis Management), Prof Miljenko Lapaine (Map Projections), Prof Jesús Núñez (Cartography and Children), Prof Philippe de Maeyer (Map Production and Geo-Business) and Prof Vladimir Tikunov (GI for Sustainability).

The Conference program featured five keynote presentations, which attracted the greatest interest amongst participants:

- From the Early Digital Technologies to Web 2.0 Based Cartography in the Thematic Maps by László Zentai, Hungary
- Building a Global Earth Observation System of Systems (GEOSS) by Barbara Ryan, Director of GEO, USA
- Cartography and Other Key Components of the GIS Platform for a Mobile First World by Michael Gould, Esri, USA
- 21 Century GIS Workflows Fusing the Real and Digital World by Robert Nagy, Intergraph, Hexagon Geospatial, Hungary
- 3D GIS: the Technology behind the Pretty 3D Picture by Sisi Zlatanova, the Netherlands
 The remaining 107 reports were presented in 18 oral sessions and 27 reports in 5 poster sessions. The best 25 reports were published by Springer Verlag in the book Thematic
 Cartography for the Society edited by Temenou-

jka Bandrova, Milan Konečný and Sisi Zlatanova (www.springer.com/earth+sciences +and+geography/geographical+information+systems/book/978-3-319-08179-3). Other reports have been published in the Conference Proceedings (cartography-gis.com/docsbca /5ICCandGIS Proceedings.pdf).

The conference was accompanied by three exhibitions enjoyed by all participants and guests. The *Discovering Black Sea (II - XIX centuries)* exhibition, authored by Dr Stefan Peykov, was organized by the Sofia University, Primorsko Municipality, Primorsko Club Ltd., International Trade and Cultural Center GEOPAN – Burgas. The retrospective national edition of the Barbara Petchenik Children's World Map competition *Map of the World* attracted a lot of attention. Finally, the Military Geographic Service displayed the latest published topographic maps of the Bulgarian territories.

During the conference three ICA Commission organized their meetings: Cartography and Children, Cartography in Early Warning and Crises Management, and Map Projections.

The Executive Board of Bulgarian Cartographic Association (BCA) awarded Prof Milan Konečný and Prof Milenko Lapaine with a special bronze statuettes for their contribution to the creation and development of BCA and cartography in Bulgaria. Sponsors and all the organizations that have been contributed to the organization of the conference were also rewarded with Bulgarian traditional souvenirs.

Kremena Boyanova from Bulgaria and Naiara Aginako from Spain won the young scientist award. Competition was extremely tight, with 28 PhD students contending the award. The international jury consisting of Lyubka Pashova (Bulgaria), Prof Dariusz Dukaczewski (Poland) and Prof Rufino Perez (Spain) had a difficult task to select the winner. Each member of the jury gave two ratings, one for the report and one for presentation by each contestant. This time, only the two winners gathered maximum points.

Besides the traditional tours to Balchik, Nessebar and Cape Kaliakra, two social evenings were organized. During the Welcome reception all participants had a chance to share experiences and ideas, enjoying the background music of Mozart, Gershwin, jazz and film music performed by classical Dobrich quartet. Gala dinner was held at the National Restaurant *Chukurovo*, near the village of Prilep, complemented by extremely rich folklore program showcasing Bulgarian traditions and culture.

At the end of the gala dinner an unexpected natural disaster happened, which stranded all guests and forced them to an overnight stay at the restaurant. 19 June 2014 was a black day for Varna and Bulgaria. Big floods caused by a storm and heavy rain led the Batovska River to rise by 5 meters. The roads were destroyed and nearly 100 people were stranded without life-saving medicine and essential belongings. There was insufficient food available at the restaurant. It was a crisis situation in practice! After repeated attempts to resolve the situation and evacuate participants, Bulgarian Army came to the rescue with two military helicopters. We expressed our extreme gratitude for the entire rescue operation to Colonels Gladkov, Danchev and Markov from the Military Geographic Service and the Minister of Defence Mr Angel Naydenov. The crew of both helicopters will be awarded by the Bulgarian Cartographic Association with certificates.

Temenoujka Bandrova | Bulgarian Cartographic Association | *Bulgaria* ●

Temenoujka Bandrova hands over the Bulgarian Cartographic Association Awards to Milenko Lapaine (left) and Milan Konečný; rescue operation by the Bulgarian Army | Photographs courtesy of Temenoujka Bandrova





GeoCart'2014 Conference

Cartographic Journeys through Space and Time

The 7th National Cartographic Conference, GeoCart'2014, the 42nd ANZMapS Conference and the 3rd ICA Regional Symposium on Cartography for Australasia and Oceania, were jointly held at the University of Auckland, New Zealand, between 3-5 September 2014. The Conference attracted 74 delegates from New Zealand and overseas, including Australia, Austria, Canada, Norway, United Kingdom and USA.

The Conference was jointly organised by the New Zealand Cartographic Society (NZCS, www.cartography.org.nz) and the Australian and New Zealand Map Society (ANZMapS, www.anzmaps.org), with support of the School of Environment, University of Auckland and the University of Auckland Library. It had an interesting mix of modern and historic mapping related topics – spanning the 16th to the 21st centuries!

GeoCart'2014 delivered 51 keynote, paper and poster presentations across the three days, and included the National Cartographic Exhibition which provided a sampling of the current state of map design and production that New Zealand has to offer, the best of which were adjudged in the NZCS Map Awards 2014. The winning entries, together with a selection of other entries from the Exhibition, are to represent New Zealand at the International

Cartographic Exhibition 2015 in Rio de Janeiro, Brazil. The programme also included Geo-Expo'2014, the commercial exhibition, and a rich social schedule, including excursions around Auckland, and the much anticipated Gala Dinner.

Dr Will van den Hoonaard, Saint Thomas University, Canada, opened the Conference with a quick journey through the history of women in cartography, which stimulated many subsequent discussions. The difficult decisions then had to be made about what to attend, with the programme splitting into two streams, Historical, and Social and Natural Environment. The second Plenary session was kicked off after lunch by Prof Georg Gartner, President of the ICA, whose talk on the relevance of cartography was thoughtfully received by many, and the programme branched into a Historical (part II) and National and Environmental Mapping streams. The first day was rounded off by the Poster Session, and then the social calendar started with the Ice Breaker Reception drinks where people could mingle in the Conference foyer surrounded by beautiful examples of

The second day began with an entertaining romp through the world of Dr Kenneth Field, Esri, who also had a serious point to make about the persisting relevance of cartography today. The paper sessions then split off into two themes, Archiving and Mapping of Environment, Visualisation and Modelling, with some wishing they could be in two places at once! The afternoon session was started by Kristoffer Kristiansen, who presented some fascinating insights into the workings of the Cartography

section at the Norwegian Mapping Authority. The paper sessions were again split into two themes, Mapping of Conflict and Disaster, and Remote Sensing and Georeferencing, the latter having a New Zealand focus giving many locals the opportunity to catch up on the local happenings. The Social programme continued in the evening with the Gala Dinner, during which Bill Cartwright was awarded inaugural Honorary Membership of the NZCS, amidst the fine dining and live entertainment provided by the local high school students.

The final day was started by an interesting history of the changes in representation of the island of Java on maps, given by G Allen Mawer, independent historian from Australia, which made a few think about the difference in how maps are often viewed as reality, when they always are only abstractions of reality. The paper sessions split into Urban Mapping, and Crowdsourcing and Usability themes, with many presentations relating to the application of newer technologies to modern cartography

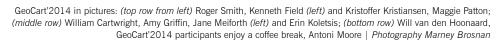
The range of the presentations at the conference was impressive, from the data complexity of Hector's Dolphin behaviour in space and time, to the beautiful and informative snapshots of Australian and New Zealand cartographic heritage. A particularly relevant and poignant reminder of the impact that war has on individuals and communities from both sides was delivered by Dr Amy Griffin, by mapping military incident records to create a Vietnam webmap, is bringing some measure of closure to both sides.

The Conference proceedings are being published as an occasional publication in the NZCS CartoPRESS series, and will be available in 2015. A publication of expanded abstracts and presentations, particularly relating to the historical mapping and research will appear in the Australian and New Zealand Map Society's journal *The Globe* (www.anzmaps.org/publications/).

The National Cartographic Exhibition and GeoExpo displays were attractive and the focus of a lot of discussion, with an opportunity to view a selection of the best entries to represent New Zealand at ICC 2015 in Rio de Janeiro in August. Tinged with a little sadness the Conference was brought to a close, and the excursions around Auckland set off. Participants had a chance to marvel at the Civic Theatre starry ceiling followed by a visit to the Auckland City Library or to take a look at exhibitions and collections housed at the Auckland War Memorial Museum.

A video produced by Marney Brosnan provides highlights from the GeoCart'2014 (www.cartography.org.nz/component/k2/item/48-geocart-2014-highlights). We look forward to the next Conference in two years!

Tim Nolan and Igor Drecki | New Zealand Cartographic Society | New Zealand ●









Prof Georg Gartner, President of the ICA (*Ieft*) and delegates at the 10th International Conference about Cartography and Geoinformation in Zagreb, Croatia | *Photograph courtesy of Miljenko Lapaine*

10th International Conference about Cartography and Geoinformation

The 10th Jubilee International Conference about Cartography and Geoinformation was organized by the Croatian Cartographic Society, 10-12 October 2014 in Zagreb, Croatia. It was endorsed by the Croatian Academy of Engineering, International Cartographic Association (ICA), International Federation of Surveyors (FIG) and European Spatial Data Research Network (EuroSDR).

The Republic of Croatia has been a regular member of the ICA since 1995, and the Croatian Cartographic Society represents Croatia in that Association. This Conference was a continuation of the intensive work undertaken by the Croatian cartographers internationally and provided opportunity to continue this series of conferences related to cartography.

The Conference program featured five keynote lectures delivered by:

- · Prof Georg Gartner, President of the ICA
- Dr Suchith Anand, Chair of the ICA Commission on Open Source Geospatial Technologies
- Prof Joep Crompvoets, Secretary-General of EuroSDR
- Assist Prof Dušan Petrovič, member of the ICA Commission on Mountain Cartography
- Prof Yerach Doytsher, Chair of FIG Commission 3 on Spatial Information Management and the President of the Association of Licensed Surveyors in Israel

The three-day conference included 20 lectures, an exhibition of geological maps, an orienteering competition, an awards ceremony for the best children's drawings, and a full day walking tour to the Medvednica Mountain.

The Conference was followed by the seminar The Role of Geodesy and Geoinformatics in Sustainable Development, which was organized by the IT Section of Student Council of the Faculty of Geodesy, University of Zagreb. Keynotes at the seminar were delivered by Dr Suchith Anand, Prof Yerach Doytsher and Prof Vladimir Tikunov, Chair of the ICA Commission on Cartography and Sustainable Development.

For more information, including all abstracts and presentations from the Conference, please visit the Croatian Cartographic Society website (www.kartografija.hr).

Miljenko Lapaine | Croatian Cartographic Society | Croatia

AutoCarto 2014



AutoCarto 2014 was held in Pittsburgh, Pennsylvania, USA, 5-7 October 2014. On 5 October, two ICA workshops were

held. Prof Dr Miljenko Lapaine, Chair of the ICA Commission on Map Projections, held a workshop with 15 attendees. Dr Paulo Marcio Leal de Menezes, Chair of the ICA Working Group on Toponymy, held a workshop with 8 attendees.

Nearly 100 participants convened on 6 and 7 October for 72 paper presentations in 16 concurrent sessions, plus nine poster presentations. Attendance included a very international audience with a number of attendees from Europe and Asia.

The plenary session opened with a presentation by Dr Paulo Marcio Leal de Menezes on the ICC 2015 in Rio de Janeiro. Dr Duane Marble, a pioneer in GIS gave the keynote speech entitled *Through a Glass Darkly: Historical reflections on the Birth of a New Modality.* It was an intriguing look back at the evolution of GIS and the implications for the future of this rapidly evolving technology.

AutoCarto 2014 was held sequentially with the annual North American Cartographic Information Society (NACIS) Conference, with the latter starting on 8 October with Practical Cartography Day followed by two days of paper presentations, a large map gallery with poster presentations, plus four half-day workshops on 11 October. During the evening banquet on 10 October, Dr Anne Kelly Knowles gave the keynote speech titled *Do maps really Tell Stories? The problem of Narrative Time in Cartography.*

The Conference was well received by attendees with many opportunities for interaction and critical discussions of the presentations. Thanks are extended to Dan Cole, Program Director for AutoCarto 2014 and the international program committee he assembled. The Cartography and Geographic Information Society is grateful to our Gold sponsor Esri, our Silver sponsor USGIF, our Bronze sponsor Taylor and Francis, and to the ICA for its endorsement and support.

Eric Anderson | Cartography and Geographic Information Society | *USA* ●

INCA Executive Meeting and Map Quiz

The 145th Executive Committee meeting of the Indian National Cartographic Association (INCA), an affiliate member of ICA, was held on 22 September 2014 at Hyderabad, India, prior to the INCA Congress. The meeting was chaired by Dr Swarna Subbarao, President of INCA and Surveyor General of India.



High school students participating in the annual INCA Map Quiz, November 2014 | *Photograph courtesy of Amod Srivastava*

The annual INCA Map Quiz for high school students was held on 9 November 2014 at eleven centres throughout India. In total, 1,100 students took part in the Quiz.

Amod Srivastava | Indian National Cartographic Association | *India*



Prof Milan Konečný (*left*) receives the Yellow River Frienship Award from Mr Xie Fuzhan, Governor of Henan Province, China | *Photograph courtesy of Milan Konečný*

Yellow River Friendship Award for Milan Konečný

It is our pleasure to announce that Prof Milan Konečný, former President of the International Cartographic Association (2003-2007), received the prestigious Yellow River Friendship Award from Mr Xie Fuzhan, Governor of the Henan Province of China. The Award is delivered once a year to teachers and scientists from abroad who are actively involved in various projects in the Henan Province, the largest province of China. Prof Konečný's Award was acknowledged by Prof Georg Gartner,

President of the ICA, who wrote: "My sincere congratulations! We are all aware of your work in China, but this award, which recognises your contribution on such a high level is both, a testimony to your successful work and that Cartography and Cartographers are recognised internationally."

In joining Prof Gartner, the entire ICA community sends its congratulations!

Igor Drecki | Editor ICA News | ICA •

New Editor for CaGIS Journal

The Board of the Cartography and Geographic Information Society (CaGIS) has selected Dr Nicholas Chrisman as the new Editor of *Cartography and Geographic Information Science* journal, the official publication of CaGIS (see journal's profile in *ICA News*, No 51, December 2008, p 6).

Dr Chrisman officially began his appointment on 1 October 2014. He has worked in the domain of geographic information for 42 years, developing innovative techniques to analyze and display information about the earth and the people who inhabit it. Themes in his work have included addressing data quality, dealing with time and change, and examining institutional

and social settings of technology. He was a member of the innovative team at the Harvard Laboratory for Computer Graphics and Spatial Analysis from 1972-82. He then worked with the Dane County Land Records Project in Wisconsin. He was a professor at the University of Washington from 1987 to 2014. From 2005-2012, he led the GEOIDE Network, a network of researchers and user communities across Canada. In 2013, he became Discipline Head, Geospatial Sciences at RMIT University in Melbourne, Australia.

Dr Chrisman published his first article (with Tom Peucker) in 1975 in *The American Cartographer*, the predecessor of *Cartography and Geographic Information Science*. His specialities include geographic information analysis, geospatial sciences, geomatics, data quality investigations, analytical cartography, network of scientists, collaboration, research and innovation networks.

Dr Chrisman replaces Dr Michael Leitner who served as Editor of *Cartography and Geographic Information Science* for six years and made many improvements to the journal.

Dr Chrisman's broad knowledge and experience, coupled with his distinguished career in the spatial sciences, will continue to enhance the reputation of Cartography and Geographic Information Science.

E Lynn Usery | Cartography and Geographic Information Society | *USA* ●

obituary

Ramón M Lorenzo

06.07.1945 - 12.09.2014



Ramón M Lorenzo was born on 6 July 1945 in Foz, Lugo Province, Spain.

His education was influenced by the world of cartography and geographic information since his studies at the Naval School where he

became an officer in the general Navy corps. His first specialisation was nautical charting, which he studied between 1973-1974 at the Hydrographic Institute in San Fernando, Cadiz. At that time he was also a lecturer aboard the *Juan Sebastian Elcano* training ship and until 1976 participated in drawing nautical charts for the island of Mallorca.

He joined the corps of geographical engineers and between 1976-1977 attended the specialisation course at the National Geograph-

ic Institute (IGN). Upon completing the course he started his professional career at IGN, first being in charge of the National Topographic Map 1:25,000. Two years later, he took up the position of Director at the new IGN office in Galicia, located in A Coruña, where he carried out extensive cartographic activities until 1989.

From 1989, he was Director of the National Geographic Information Centre, where he promoted a wide-ranging project for the development, implementation and use of new geographic information technologies in both the public and private sectors.

During 1998-1999, he was a Spanish delegate to the European Commission for the development of the Galileo project, a European Satellite Navigation System, and participated in numerous meetings of its Steering Committee. In 1999, he was a Spanish delegate to the United Nations Conference on the exploitation and peaceful use of outer space (UNISPACE III)

From 2000-2012, he was Director of the Publications Office at the Spanish Ministry of Public Works. He was responsible for the Official Road Map of Spain, published in both CD-Rom and printed book formats.

He spoke at numerous conferences about cartographic developments and their application in his career. He also published widely,

primarily in journals specialising in geographic information. In 2001, he produced a book *Cartography: Urban Planning and Property Development,* published by CIE-Dossat.

His teaching experience was extended as a lecturer in cartography on the Advanced Course on Property Management and Analysis, at the Comillas Pontifical University in Madrid. In 2002 he started teaching the cartography module in the "Advanced Course for Specialisation in Planning and Territorial Development" at the University of Santiago de Compostela as well.

Ramón M Lorenzo was decorated the Knight Commander of the Spanish Order of Civil Merit in 1982 and of Spanish Order of Isabel la Católica in 2003.

Between 2003-2007, he served as Vice President of the International Cartographic Association (ICA) and in 2005 received a Diploma for outstanding services to the ICA. He was President of the 22nd International Cartographic Conference organized in A Coruña in July 2005.

Ramón M Lorenzo was President of the Spanish Society of Cartography, Photogrammetry and Remote Sensing from 1996 to 2014.

Pilar Sanchez-Ortiz | Spanish Society of Cartography, Photogrammetry and Remote Sensing | Spain ●

calendar

march 2015

7-19: International Symposium on Cartography in Internet and Ubiquitous Environments (CIU 2015) | Tokyo | Japan | ubimap.csis.u-tokyo.ac.jp/ciu2015/

april

20-22: Interexpo Geo-Siberia-2015 | Open-Source Geospatial Solutions for Public Benefits | Novosibirsk | Russia | expo-geo.ru/event/4-interekspo_geo-sibir/

ICA Session in FIG Working Week | Sofia | Bulgaria | www.fig.net/fig2015/index.htm

27-29: 10th Jubilee Conference and Workshop on Digital Approaches to Cartographic Heritage | Corfu | Greece | xeee. web.auth.gr/ica-heritage/corfu_2015.htm

june

09-10: International Workshop on Supporting Future Earth with Global Geo-information | Beijing | China | ngcc.sbsm. gov.cn/article/isprs_cn/news/201408/2014080000 5027.shtml

07-10: GI Forum 2015 | Geospatial Minds for Society | Salzburg | Austria | www. gi-forum.org/

august 2015

ICA Commissions on Use and User Issues & Cognitive Visualization Joint Workshop | Designing and Conducting User Studies | Curitiba | Brazil | http://www. univie.ac.at/icacomuse/index.php?title=ICC2015_ WS1

20-21: ICA Commissions on Maps and the Internet & Education and Training Joint Workshop | Curitiba | Brazil

ICA Commissions on Cognitive Visualization, Use and User Issues, GeoVisualization & Map Design Joint Workshop | Curitiba | Brazil | www.geo.uzh.ch/ microsite/icacogvis/icc15 ef.html

ICA Commissions on Geoinformation Infrastructures and Standards & Open Source Geospatial Technologies Joint Workshop | Rio de Janeiro | Brazil | sdistandards.icaci.org/

1-22: ICA Commission on Art and Cartography & Maps and Society | Mapping Ephemeralities / Ephemeral Cartographies | Rio de Janeiro | Brazil | artcarto.wordpress.com/2014/11/10/mappingephemeralities/

1-22: 18th ICA Workshop on Generalisation and Multiple Representation | Rio de Janeiro | Brazil | http://generalisation.icaci.org/ index.php/nextevents/

ICA Commissions on Cartography and Children, Maps for Blind and Partially Sighted People, Planetary Cartography & Cartography in Early Warning and Crisis Management Joint Workshop | Niteroi | Brazil | niteroi2015.elte.hu/

ica affiliate members

Association of Polish Cartographers | Poland www.polishcartography.pl

Attn: Assoc Prof Joanna Bac-Bronowicz | joanna.bacbronowicz@pwr.wroc.pl

Bundesamt für Kartographie und Geodäsie

Germany | www.bkg.bund.de

Attn: Prof Dr Ing Hansjörg Kutterer | hansjoerg.kutterer@ bkg.bund.de

Centro Argentino de Cartografía | Argentina www.centroargentinodecartografia.org

Attn: Prof Carmen Alicia Rey | cac@ centroargentinodecartografia.org

Chinese Cartographic Association (Chinese

Taipei) | Taiwan-China | www.ccartoa.org.tw Attn: Dr Ching Jen Kao | ccartoa@gmail.com

Dubai Municipality | United Arab Emirates | www.dm.gov.ae

Attn: Ali Mohammed Alameri | aamalik@dm.gov.ae

East View Geospatial | United States of America | www.geospatial.com

Attn: Kent Lee | matthew.tanaka@cartographic.com

Eko-Graf Cartographic Publishing House |

Poland | www.ekograf.pl Attn. Roman Janusiewicz

Escuela de Ciencias Geográficas, Universidad Nacional | Costa Rica | www.geo.una.

Attn: Marvin Alfaro Sánchez | marvin.alfaro.sanchez@ una.cr

Esri | United States of America | www.esri. com

Attn: Mark Cygan | mcygan@esri.com

Faculty of Geo-Information Science and Earth Observation (ITC), University of Twen-

te | The Netherlands | www.itc.nl Attn: Corné van Elzakker | c.vanelzakker@utwente.nl

Faculty of Information Engineering, China University of Geosciences | China | www. cug edu cn/

Attn: Assoc Prof Weihua Lin | Iwhcug@163.com

Geospatial Information Authority of Japan |

Japan | www.gsi.go.jp

Attn: Secretariat of ISCGM | sec@iscgm.org

GeoTechVision Enterprise Limited | Jamaica | www.techvisionenterprise.com

Attn: Valrie Grant | valrie@techvisionenterprise.com

HERE | Germany | www.here.com Attn: Astrid Dawson | astrid.dawson@here.com

Indian National Cartographic Association (INCA) | India | www.incaindia.org Attn: Shri Rabindranath Nanda |

Inland Waterways Authority of India | India www.iwai.gov.in

Attn: Ministry of Shipping | hc.iwai@nic.in

secretarygeneralinca935@gmail.com

Institut Cartogràfic i Geològic de Catalunva (ICGC) | Spain | www.icgc.es

Attn: Jaume Miranda i Canals | jaume.miranda@icgc.es

Instituto Geográfico Nacional España | Spain | www.ign.es

Attn: Sebastian Mas Mayoral | smas@fomento.es

Institut National de l'Information Géographique at Forestière | France | www.ign.fr Attn: Dr Sébastien Mustiere | sebastien.mustiere@ign.fr

Intergraph | United States of America | www. intergraph.com

Attn: Jon Thies | jon.thies@hexagongeospatial.com

Land Information New Zealand | New

Zealand | www.linz.govt.nz

Attn: Chris Kinzett | media@linz.govt.nz

Moscow State University of Geodesy and Cartography | Russia | www.miigaik.ru Attn: Prof Vasiliy A Malinnikov | Igm@miigaik.ru

National Hydrographic Office | India | www. hydrobharat.nic.in

Attn: Rear Admiral SK Jha, NM | ia-inho-navy@nic.in

National Land Survey of Finland | Finland | www.nls.fi

Attn: Heli Ursin | heli.ursin@nls.fi

Ordnance Survey | United Kingdom | www. ordnancesurvey.co.uk

Attn: Paul Naylor | paul.naylor@ordnancesurvey.co.uk

Regional Centre for Mapping of Resources for Development (RCMRD) | Kenya | www. remrd org

Attn: Dr Hussein O Farah | rcmrd@rcmrd.org

Regional Centre for Training in Aerospace Surveys (Rectas) | Nigeria | www.rectas.org Attn: Prof Isi Ikhuoria | rectas@oauife.edu.ng

SuperMap Software | China | www. supermap.com

Attn: Li Ni | Iini@supermap.com

Surveying and Spatial Sciences Institute (SSSI) | Australia | www.sssi.org.au Attn: Penny Baldock | chair.sicc@sssi.org.au

UNIGIS International Association | Austria | www.unigis.net

Attn: Josef Strobl | josef.strobl@sbg.ac.at

Union of Chambers of Turkish Engineers and Architects, Chamber of Surveying and Cadastre Engineers (UCTEA-CSCE) | Turkey www.hkmo.org.tr

Attn: Prof Dr Necla Uluğtekin | hkmo@hkmo.org.tr

United Nations Cartographic Section | United Nations | www.un.org/depts/cartographic/english/htmain.htm

Attn: Ayako Kagawa | kagawa@un.org

United States Geological Survey | United States of America | cegis.usgs.gov Attn: Dr E Lynn Usery | usery@usgs.gov

University of Architecture, Civil Engineering and Geodesy, Department of Photogrammetry and Cartography | Bulgaria | www.uacg.

Attn: Assoc Prof Peter Penev | ppenev@gmail.com

University of Balamand | Lebanon | www. balamand.edu.lb/english/GIS.asp

Attn: Prof Oussama Jadayel | info@balamand.edu.lb

Wuda Geoinformatics | China | www. geostar.com.cn/

Attn: Song Aihong | songaihong@geostar.com.cn

ICA welcomes new affiliate members; for more information, please contact:

László Zentai | Secretary General & Treasurer | ICA | sg@icaci.org

children's map gallery 2013 winners and participants

